



CompeGPS began its incursion at GPS sector by selling its products during paragliding competitions. In 2001 CompeGPS launched to the market its first product: **Air**, a specific software for aerial activities.

In its first release, **Air** software was able to verify if participants fulfilled the rules of the competitions and visted each of the points set by the organization. At that moment, Air was commonly used in that kind of competitions. By doing these promotion campaigns, CompeGPS forged its own reputation at GPS sector.

Years passed by and CompeGPS continued developing software until the launch of the terrestrial version of Air software: Land. Today, CompeGPS Team SL is a top company in outdoor cartographic and GPS navigation, developing applications for GPS, PC and mobile phone. Its products are recognized as best in class by international press and customers from around the world

Firm's vocation

The aim of CompeGPS is to help its customers to have nicer and easier Outdoor experiences, providing them the most powerful and professional outdoor GPS navigation software. Our products are suitable to all kinds of activities: hiking, climbing, skiing, mountain biking, geocaching, running, car driving, air activities...

In order to fulfil that main objective, CompeGPS is continually updating its softwares to take full advantage in the market. Thanks to a devoted international team, CompeGPS is continually listenning to users and trying to maintain a fruitful interaction to implement innovations according to their preferences and suggestions.

Moreover, CompeGPS is constantly signing agreements with ordnance surveys from different country to offer the best digital cartography to its users. CompeGPS is also working hard to make its products compatible with the most commonly used formats.



- Created in 2001
- Planning, navigation and analysis tools
- Outdoor ready GPS devices
- Ø Desktop software (Windows/Mac)
- Applications for iPhone/iPad/Android
- Ø Maps portfolio from all around the world
- Headquarters in Spain (Barcelona)
- 30 employees



Products

COV 61

Land / Air

Land and Air are softwares specially designed to get the very best out of outdoor activities: Land is the ideal software for terrestrial activities, while Air is has been designed for aerial activities. Softwares are compatible with Windows and Mac operating systems. Land and Air are the perfect tools to prepare, navigate and analyse routes and itineraries. Due to a very simple interface, both applications can be managed by both amateur or professional users.

Maps are the essential element when working with Land or Air. Get the opportunity to display several maps formats such as digital maps, maps downloaded from the internet, maps calibrated by the user, etc...

Once maps have been loaded, the user will be able to manage on them all the necessary information: create routes, tracks and waypoints. After each outdoor activity, get the opportunity to analyze whole results with detailed information and display the 3D viewing mode providing the most realistic and spectacular representation to replay your best performances, in real time.

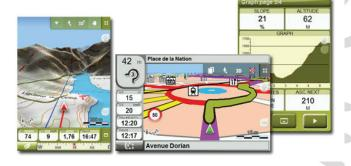
TwoNav

TwoNav is a very intuitive and powerful software for outdoor activities. A dual navigation system (On-Road/ Off-Road) to perform most of your outdoor activities (hiking, biking, skiing, geocaching, ...). TwoNav can also guide you when driving. A single solution for all your orientation needs.

Let us provide you with a single navigation solution for all your orientation needs. Just one tool to find your way in any kind of environment.

TwoNav application is compatible with:

- TwoNav GPS
- Windows and Mac
- Smartphone: iPhone/iPad, Android, Windows Mobile




Maps Porfolio

CompeGPS presents to you one of the most extensive catalogue of maps in the market. This portfolio includes all kind of maps: topographic maps, orthographic maps, urban maps, elevation reliefs...

The vast majority of maps in our portfolio are provided by the state cartographic institutions: Spain (IGN), France (IGN), Germany (BKG), Finland (Maanmittauslaitos/Lantmäteriverke), Switzerland (SwissTopo), Netherlands (TDK), Belgium (IGN/NGI)... Maps contain the most accurate scale.

Maps included in this portfolio can be used with TwoNav navigation software (GPS, PC or Smartphone), as well as with Land and Air (route preparations and analysis).





GPS range

Our innovative products span various areas of interest, including automotive, aviation, marine, fitness, outdoor recreation and wireless applications. A range of four different GPS devices, each one focused on specific needs (all of them include TwoNav navigation system):

- **W** TwoNav Aventura: The most versatile GPS in the market.
- Wow Sportiva: The lightest GPS for hikers.
- TwoNav Sportiva+: Get the best of your rides (ANT+ technology)
- Wow Two Nav Delta: Specially designed for motor activities.



B to B

Software integration

CompeGPS is a very flexible OEM provider willing to discuss any new feature or idea comming from our customers. CompeGPS can offer you:

- Personalization: Custom all elements of the skin interface, splash screen, sounds, road appearance...
- Multilanguage support: Already translated into English, Spanish, French, Italian, German, Portuguese and Catalan.

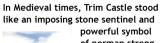
Tourism solution

Get the chance to offer to your customers a simple solution for a unique touristic navigation. This application allows you to customize all points of interest of your designed trip, both in urban zones and nature.

Offer to your customers the best of our technology without prior training: the information displayed by the GPS will be what you previously defined. They will only need to follow the prepared instructions.

Get the best of a unique and extremely simple interface application. All kind of trips can be supported by this software: pedestrian, bike, or even 4x4... Touristic route

Castle





of norman strength at the edge of the Pale, the small area of Anglo-Norman influence

on Ireland's eastern coast. To go beyond the Pale was to enter the hostile world of the Gaelic Irish. Here at the edge, the two sides would have met - in conflict and in



14



Markets

CompeGPS is currently selling its products to over 10 countries: Spain, France, Germany, Italy, United Kingdom, Australia, Poland, Hungary, Finland, etc...

CompeGPS is ready to reach other markets in the near future.

Distribution chain

Our products are sold by distributors who resell them to retailers. CompeGPS has distributors in England, France and Germany.

The wide range of products offered by CompeGPS are also available at: www.compegps.com. The Website is currently available in English, French, Spanish and Catalan.

Facts & Figures

CompeGPS is getting bigger every year. This growth is determined due to the addition of new products and the penetration of this company to foreign markets. In 2009, CompeGPS doubled its benefits, and in 2010 we welcomed over 40.000 TwoNav users.

Ivan Twose: CompeGPS CEO

Ivan Twose, is president and founder of CompeGPS. He began his career as a programmer in the pharmaceutical company Grifols.

In 2001 he started working on software ideas, but not until 2003, when he was totally devoted to his passion: develop a navigation software for outdoor activities.





@CompeGPS

facebook.com/CompeGPS

CompeGPS Team SL www.compegps.com - wwwTwoNav.com



